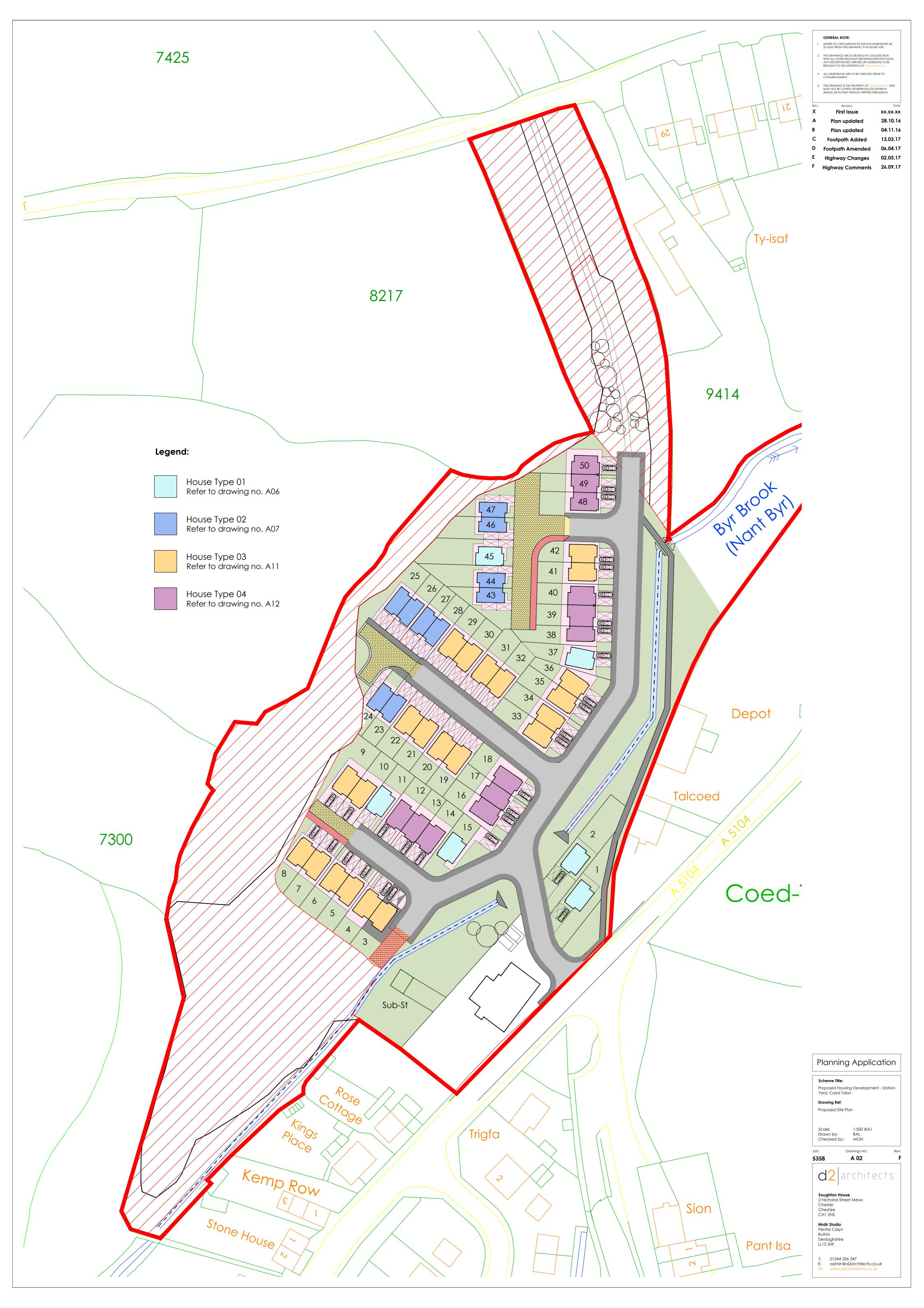
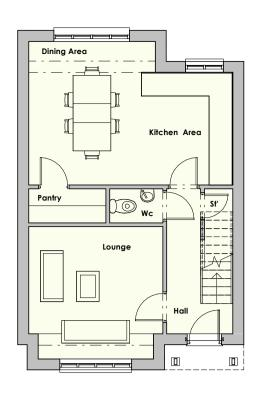
Application reference:

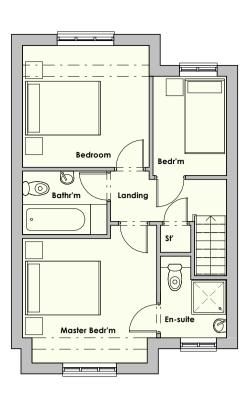
Ref: 055798

Reserved Matters (Access, Appearance, Landscaping, Layout and Scale) Required by Condition No. 2 of Outline Planning Permission Ref: 051831 at Station Yard, Corwen Road, Coed Talon.





Ground Floor Plan
Scale: 1:100



First Floor Plan

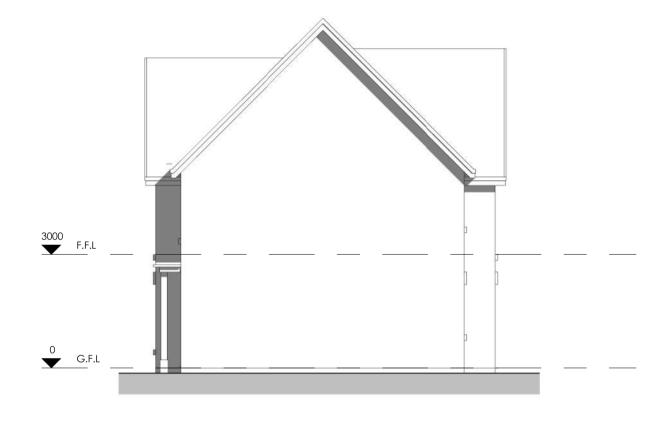




Scale: 1:100



Front Elevation
Scale: 1:100

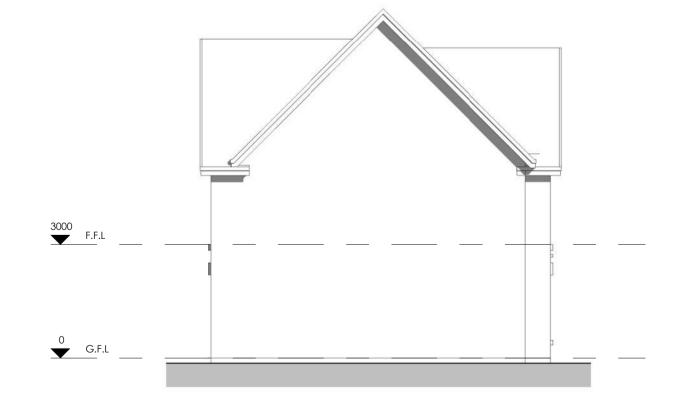


Side Elevation 1
Scale: 1:100

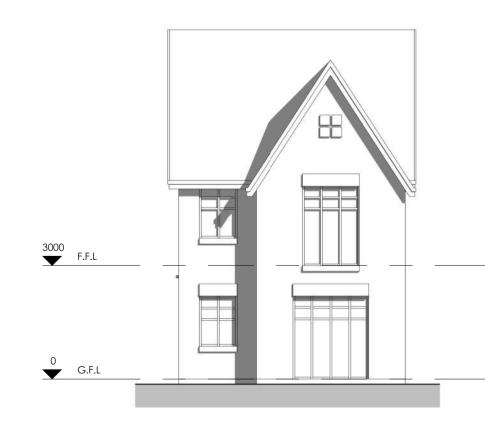








Side Elevation 2
Scale: 1:100



Rear Elevation
Scale: 1:100

Scheme Title: Station Yard, Coed Talon Drawing Ref: House Type 01 Scale @ A1:

Drawn by: AHJ
Checked by: ROL 15/07/16

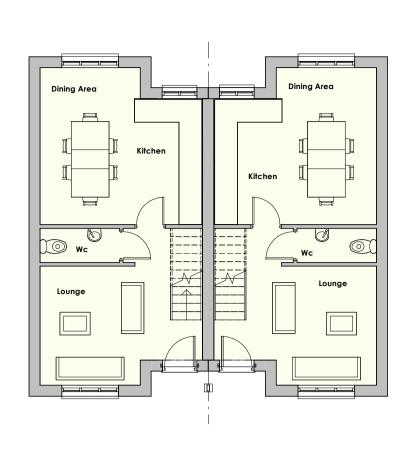
Drawing No: 5358 A06



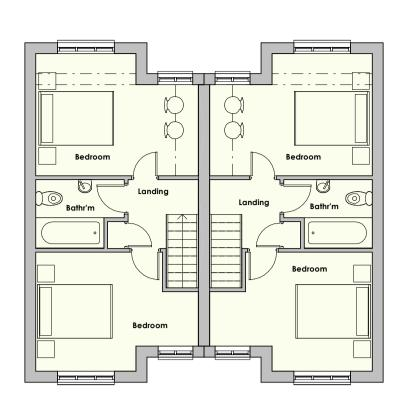
Soughton House 2 Nicholas Street Mews Chester Cheshire CH1 2NS

Hirdir Studio Pentre Celyn Ruthin Denbighshire LL15 2HF

T: 01244 326 347 / 01824 562012
E: admin@d2architects.co.uk
W: www.d2architects.co.uk







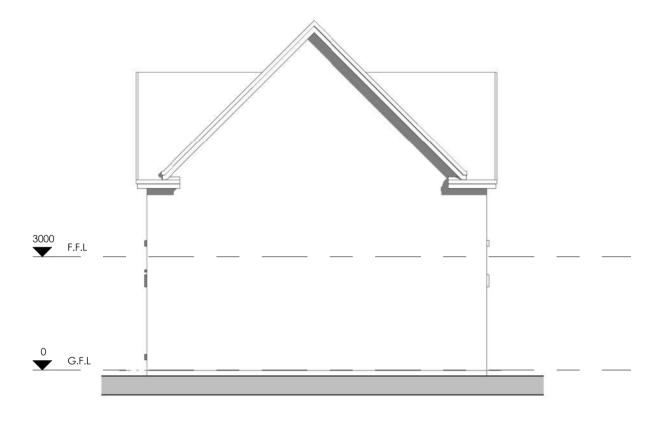
First Floor Plan
Scale: 1:100







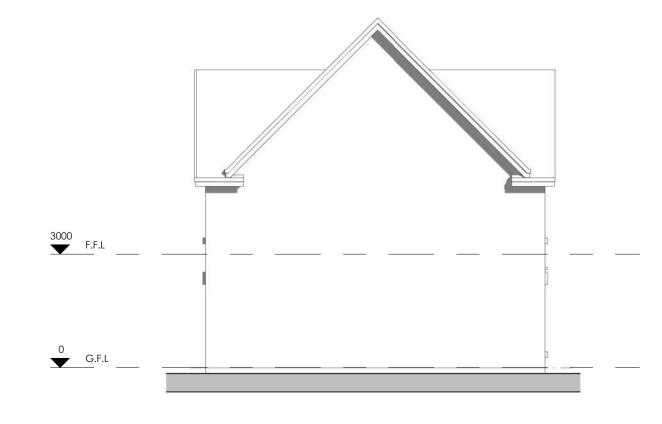
Front Elevation
Scale: 1:100



Side Elevation 1 Scale: 1:100







Scale: 1:100



Rear Elevation
Scale: 1:100

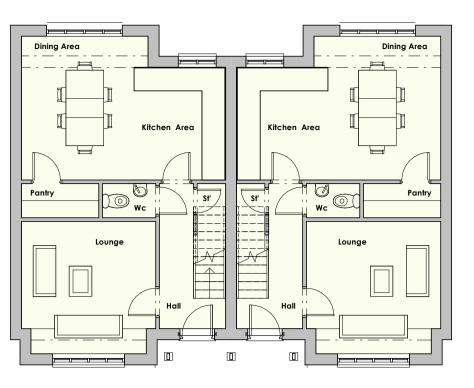


Scheme Title: Station Yard, Coed Talon

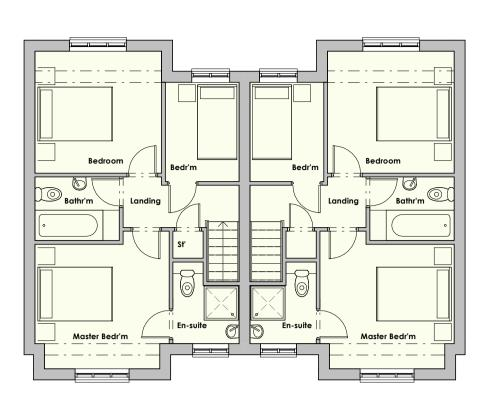
Drawing Ref: House Type 02

Scheme updated 01.11.16





Ground Floor Plan Copy 1
Scale: 1:100



First Floor Plan
Scale: 1:100







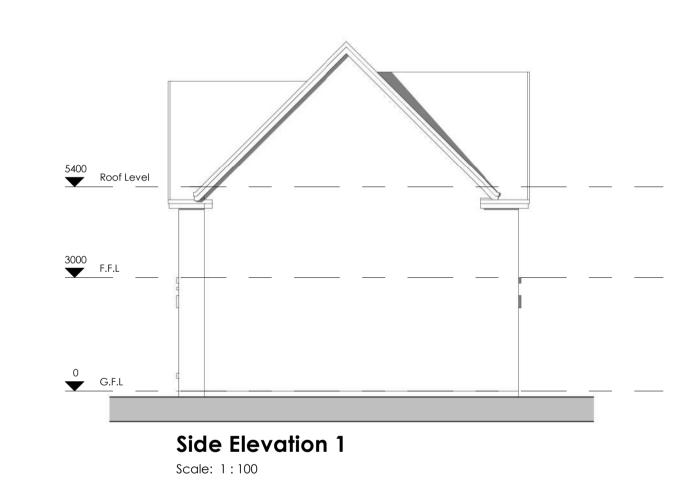
Front Elevation

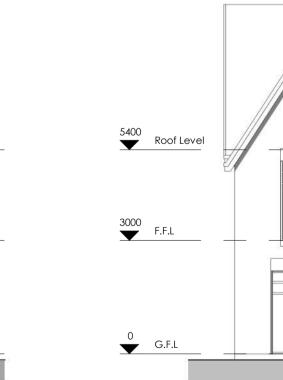
Scale: 1:100

S400 Roof Level

3000 F.F.L

G.F.L





Side Elevation 2

Scale: 1:100



Rear Elevation

Scale: 1:100





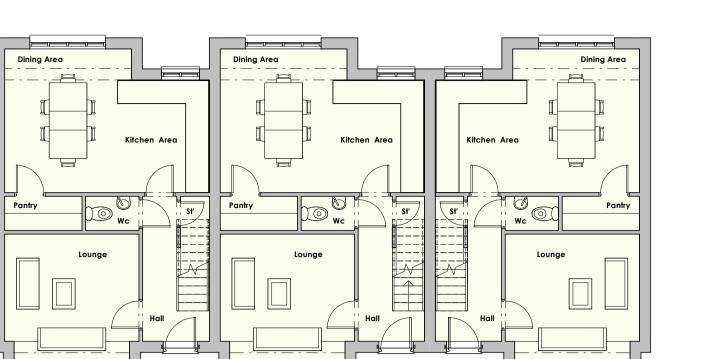


Hirdir Studio Pentre Celyn Ruthin Denbighshire LL15 2HF

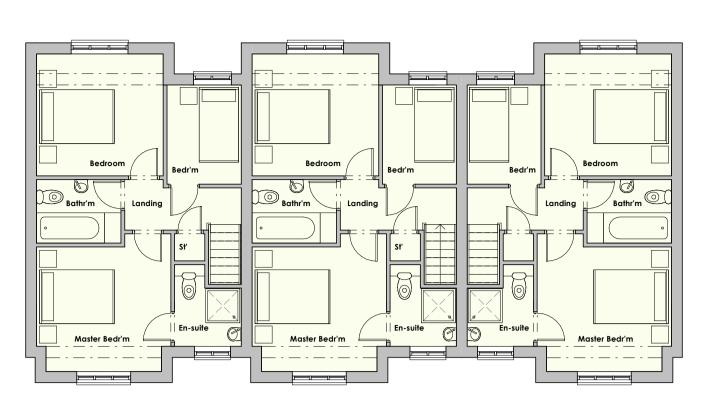
T: 01244 326 347 / 01824 562012
E: admin@d2architects.co.uk
W: www.d2architects.co.uk







Ground Floor Plan
Scale: 1:100



First Floor Plan
Scale: 1:100





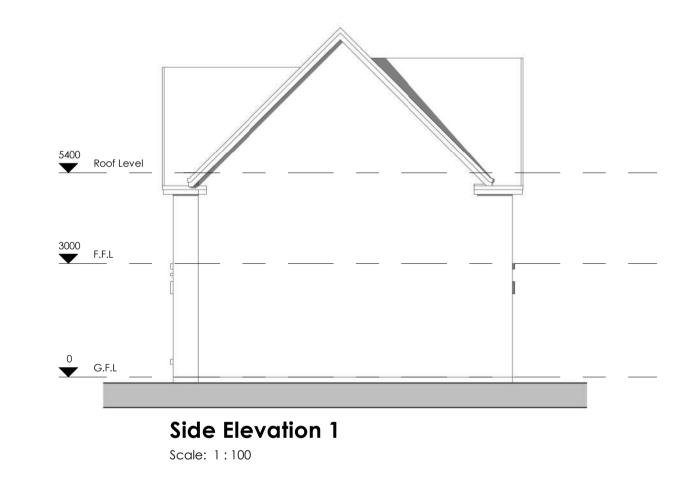


Front Elevation
Scale: 1:100

S400 Roof Level

3000 F.F.L

O G.F.L





Side Elevation 2

Scale: 1:100



Scale: 1:100





Scale @ A1: As indicated

Drawn by:

AHJ